

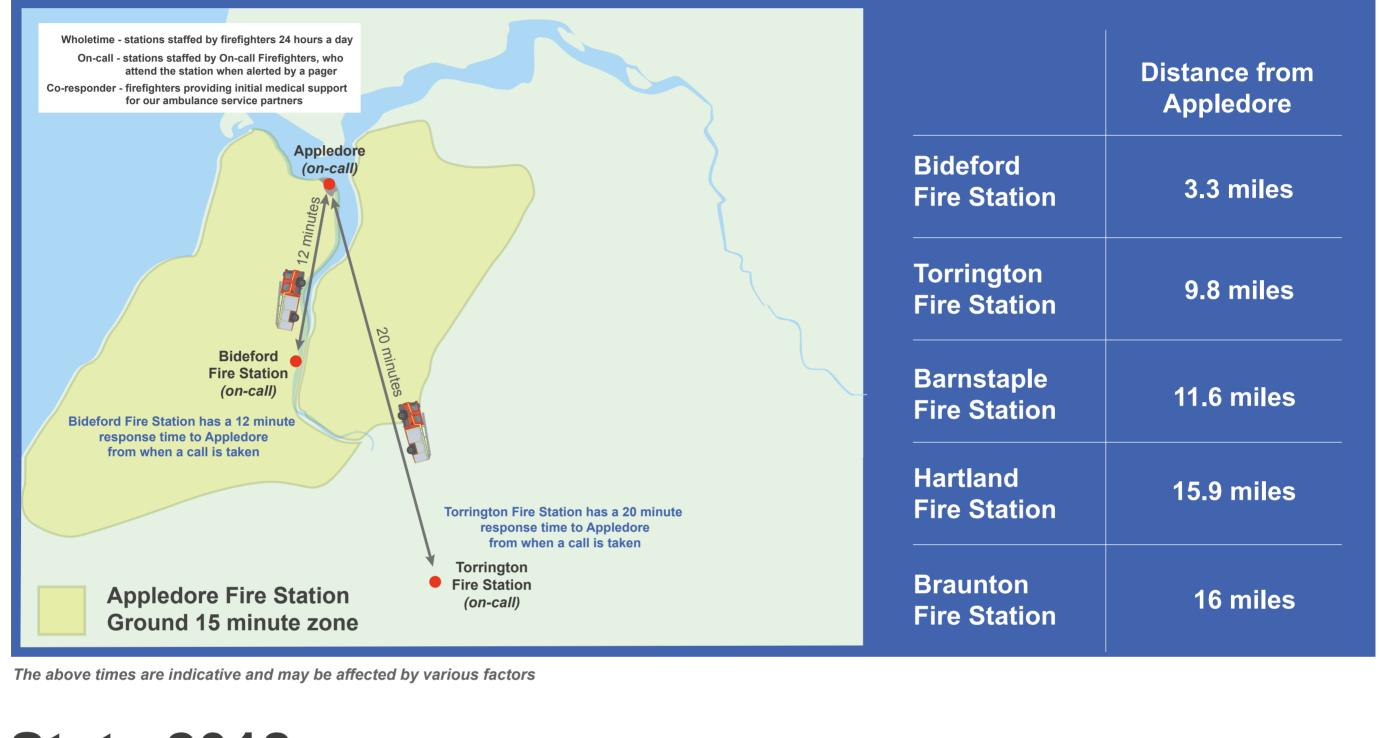


## **Appledore Fire Station**

Appledore is an on-call station with one fire engine situated at the northern end of the peninsula on which the settlements of Appledore, Westward Ho! and Northam sit. The geography of its response area is small and bound on three sides by water (the Taw and Torridge estuaries and Bideford Bay).

Over the past five years Appledore has attended an average of 2.5 incidents per month, with just under 45% (65 of 148) of these attendances outside from their own station area. The station area sees a low level of demand, averaging 10.8 primary fires and 2.2 RTCs per year.

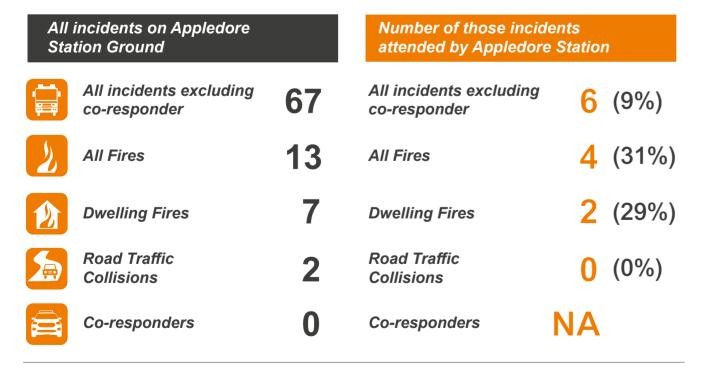
The proximity of Bideford Fire station means that it covers much of Appledore's station area within its 10 minute response zone, this includes the town of Northam which is the largest town in the station area. Therefore Appledore is profiled as a low risk area.

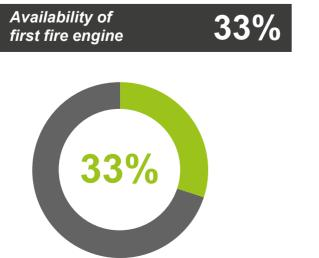


## **Stats 2018**

This data relates to attendances made by fire engines from the stations at incidents in 2018

## **Appledore Fire Station**





All incidents on Bideford Station Ground			Number of those incidents attended by Bideford Station	
	All incidents excluding co-responder	225	All incidents excluding co-responder	<b>211</b> (94%)
2	All Fires	67	All Fires	<mark>62</mark> (93%)
	Dwelling Fires	17	Dwelling Fires	<b>17</b> (100%)
	Road Traffic Collisions	8	Road Traffic Collisions	<mark>8</mark> (100%)
â	Co-responders	1	Co-responders	NA



## **Bideford Fire Station**